

- Alternative to gridlock!
- Access to jobs, education, culture, recreation, and L.A.'s rail network
- Light rail for livable communities
- Speed, comfort, capacity for dense corridor
- Broad and growing support
- MTA approved June 2001

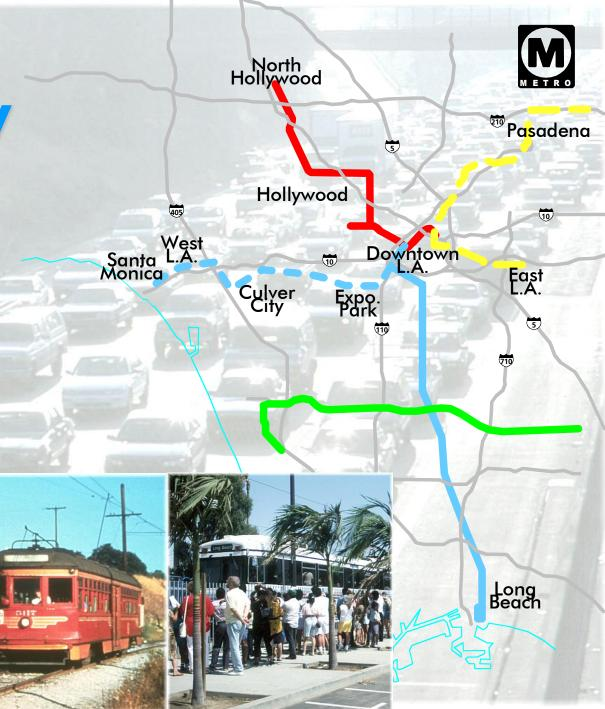
Friends 4 Expo Transit P.O. Box 64943, Los Angeles, CA 90064 310-393-9025 fax 310-393-9810 friends4expo@aol.com


friends4expo.org

12/01

Exposition Opportunity

- World-record traffic, in both directions
- **Projected growth** 300,000 residents, 200,000 jobs
- MTA-owned "Red Car" right-of-way (c.1950 – below)
- Westside link to L.A.'s growing rail network – already 248,000 trips/day
- Federal & State funding for Westside – nearly \$500 million
- MTA approved first half June 2001







Jobs

- Westside Santa Monica, West L.A., Culver City
- Downtown & Eastside
- Ladder for upward economic mobility

Education

 Santa Monica College, USC, L.A. Trade Tech

Recreation

- Coliseum (future NFL team or Olympics?)
- Staples Center
- Santa Monica Beach (busiest in California)
- Theaters & shopping

Culture

 Museums, galleries, churches, concerts





Popular, proven, & growing in nearly every major western U.S. City (photos – Portland, San

Francisco, Sacramento, Denver, Long Beach, San Diego, Dallas)

Light Rail

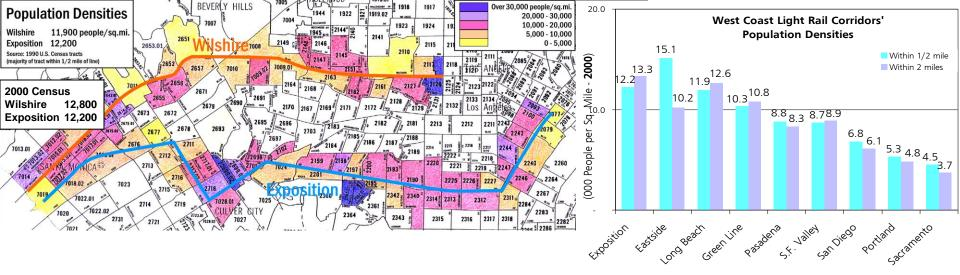
- U.S. light rail riders up 6.3% (2Q00)
- 77% Yes vote for Dallas light rail expansion bonds (Aug. 2000)
- Transit-oriented development











Speed, Comfort, Capacity

- Dense corridor population
 - 837,000 people 13,300/sq.mi. within 2 mi. (2000 Census)
 - > Long Beach, ~ Wilshire west of Western
 - 2–3 times San Diego or Portland
 - Denser employment than Blue Line's 10,900
- Light Rail = Best Investment
 - Speed 40-45 minutes vs. ~1 hour for busway alternative
 - Comfort for both current drivers and bus riders
 - Capacity for projected 51,400 riders/day 1 train (228 seats) = 6 buses (@40 seats)
 - Lower operating costs and capital cost/passenger than busway
 - Busway would permanently under-serve the Westside





Sacramento Bee

WALK to river, <u>lite rail</u>. Butterfield 4br 2 1/2 ba

Los Angeles Times


LB 2br cond, gar, park flr, 4 blks to bch + <u>blu line</u>, ...

SAN DIEGO UNION-TRIBUNE

2000sf, 5br, 2ba fam rm... on quiet cul-de-sac <u>walk to trolley</u> & park. ...

Contra Costa Times

RARE FIND! 3000 sq. ft., 5 bdrm., ... family room, formal dining room, <u>minutes to BART</u>. ...



Neighbors

- Plan for safety & quiet
- Parks and a bike path 50 or 100-foot-wide right-ofway
- Value of rail access ads
- Follow good design examples from other cities –Shaker Heights, Innsbruck

"I could walk to the station and ride to Staples Center or Santa Monica.

It would change the way I feel about Los Angeles."

